Improving AIRNow's Linkage to AQS

John E. White, Phillip G. Dickerson, and Scott A. Jackson U.S. Environmental Protection Agency, AIRNow Program Research Triangle Park, NC

Alan C. Chan, Timothy S. Dye, and Adam N. Pasch Sonoma Technology, Inc. Petaluma, CA

> 2010 AQS Conference Colorado Springs, CO June 7-11, 2010







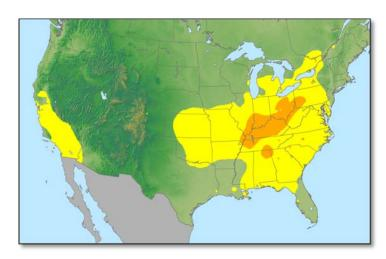
Outline

- Overview of AIRNow
- File formats
 - OBS format
 - AQCSV format
- Air quality data exchange node
- Schedule

Overview of AIRNow (1 of 3)

AIRNow provides a common framework for acquiring and distributing air quality information that

- Fosters community effort among federal, state, local, and tribal air quality agencies (130+)
- Collects, quality assures, and transfers real-time and forecasted air quality information to the public
- Communicates air quality via the Air Quality Index (AQI)
- Issues weather/air quality news stories
- Enables partnerships with national media
- Provides air quality education and outreach





Overview of AIRNow (2 of 3)

Systems

Centralization: one-stop data source for real-time/forecast data

Quality control: automated and manual quality checks

AQI conversion: consistency across the nation

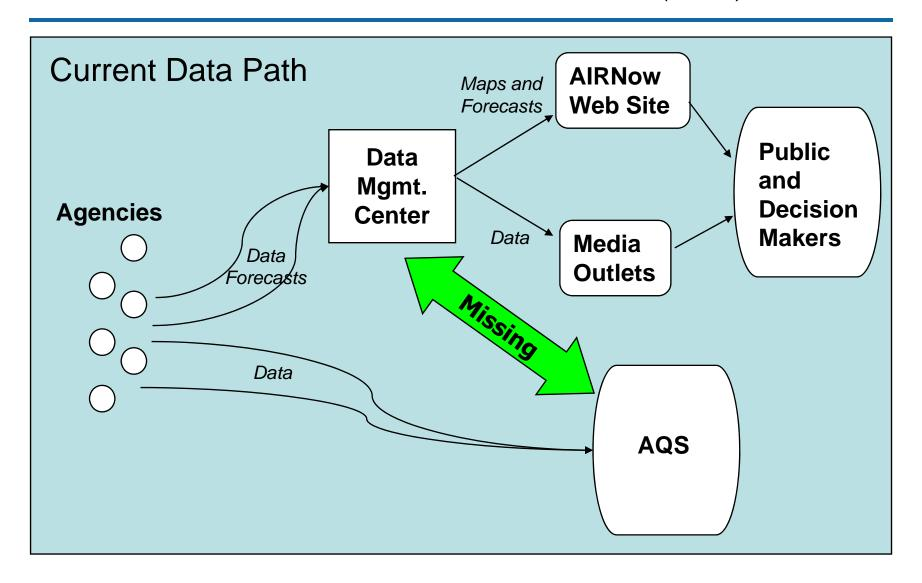
Mapping: quick mapping methods

Distribution: data for public, media, researchers, systems

Data

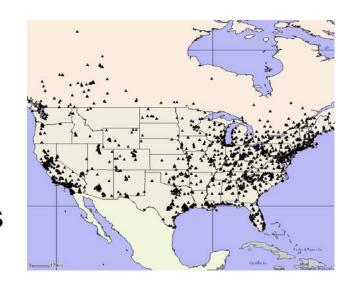
- AIRNow data are considered preliminary and unofficial
- Air quality agencies control what data is approved for public reporting
- Raw data can be accessed through AIRNow-Tech

Overview of AIRNow (3 of 3)



OBS Format (1 of 2)

- Legacy format for data ingest into AIRNow
- Why are we phasing it out?
 - Difficult to program
 - No native support for
 - Mobile monitors
 - Three-dimensional data
 - Limited list of accepted parameters
 - No sub-hourly data
 - Applied only to North America
 - Difficult to use in mobile applications





OBS Format (2 of 2)

BEGIN FILE FORMAT VERSION, 2 AGENCY, ca8 FILENAME, 060115.ca8 DATA VERSION, 20090601 TZONE, PST, 8 BEGIN GROUP VARIABLE, OZONE DATA TYPE, POINT MEASUREMENT TYPE, SAMPLE CHARACTERISTIC, OBSERVED START DTG, 200905310000 END DTG, 200905312359 INTERVAL, 60 START REF, 0 NUMSTEPS, 24 AVG TIME, 60 UNITS, PPB STATIONS, 35 BEGIN DATA

Required for every data submittal. Makes creating a data encode and parser difficult.

AQCSV Format (1 of 3)

Supports

- AQS standards (parameter codes, POC)
- Any AQS parameters
- Speciated/lab data
- Mobile monitors data (changing location)

Allows for

- Ingest of AQS data into AIRNow web service backfill will be xml aqcsv
- Bulk data updates
- Support of international data exchange
- Easy encoding and parsing of data (Excel)





AQCSV Format (2 of 3)

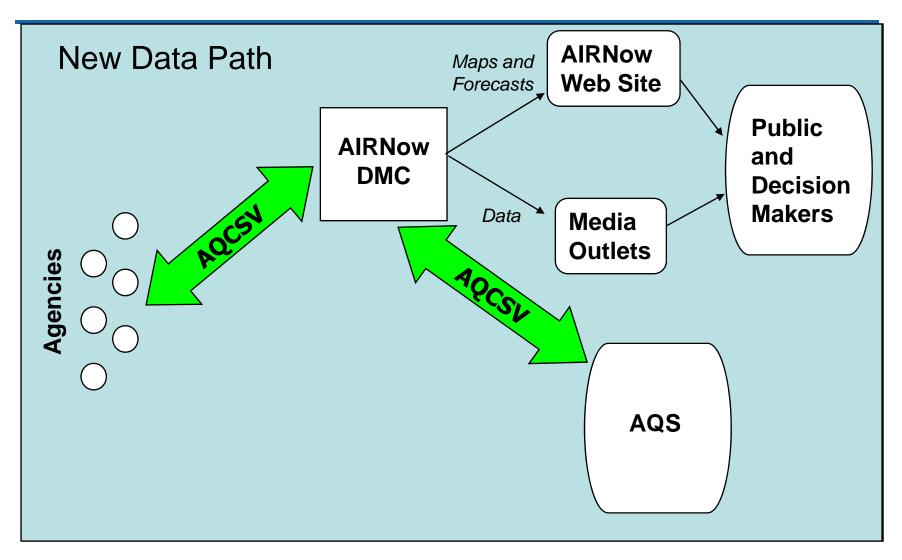
ISO Standards

- Country Codes (840 = USA)
- Date and Time
- AQS-Based
 - Parameter Codes
 - Units Codes
- Support for
 - AQS qualifier codes
 - Location information
 - Latitude and longitude
 - Elevation and GIS datum
 - Method codes
 - Measurement performance characteristics
 - Value and uncertainty

```
840060251003 0,,20090531T0000-0800,44201,60,1440,54,008 0,1 ,,,,,,,
840060251003,0,,20090531T0100-0800,44201,60,1440,53,008,0,1,,,,,,,
840060251003,0,,20090531T0200-0800,44201,60,1440,36,008,0,1,,,,,,,,
840060251003,0,,20090531T0300-0800,44201,60,1440,20,008,0,1,,,,,,,,
840060251003,0,,20090531T0500-0800,44201,60,1440,21,008,0,1,,,,,,,
840060251003,0,,20090531T0600-0800,44201,60,1440,20,008,0,1,,,,,,,,
840060251003,0,,20090531T0700-0800,44201,60,1440,34,008,0,1,,,,,,,
840060251003,0,,20090531T0800-0800,44201,60,1440,51,008,0,1,,,,,,,,
840060251003,0,,20090531T0900-0800,44201,60,1440,58,008,0,1,,,,,,,
840060251003,0,,20090531T1000-0800,44201,60,1440,66,008,0,1,,,,,,,,
840060251003,0,,20090531T1100-0800,44201,60,1440,70,008,0,1,,,,,,,
840060251003,0,,20090531T1200-0800,44201,60,1440,66,008,0,1,,,,,,,
840060251003,0,,20090531T1300-0800,44201,60,1440,67,008,0,1,,,,,,,
840060251003,0,,20090531T1400-0800,44201,60,1440,73,008,0,1,,,,,,,
840060251003,0,,20090531T1500-0800,44201,60,1440,68,008,0,1,,,,,,,
840060251003,0,,20090531T1600-0800,44201,60,1440,69,008,0,1,,,,,,,,
840060251003,0,,20090531T1700-0800,44201,60,1440,58,008,0,1,,,,,,,
840060251003,0,,20090531T1800-0800,44201,60,1440,33,008,0,1,,,,,,,,
840060251003,0,,20090531T1900-0800,44201,60,1440,25,008,0,1,,,,,,,,
```

```
840060251003 0,,20090531T0000-0800 44201 60,1440,54 008 0,1 45.4532,-100.3612,WGS84,1525,091,1,5,2,RC K L
840060251003,0,,20090531T0100-0800,44201,60,1440,53,008,0,1,45.4532,-100.3612,WGS84,1525,091,1,5,2,RC K L
840060251003,0,,20090531T0200-0800,44201,60,1440,36,008,0,1,45.4532,-100.3612,WGS84,1525,091,1,5,2,RC K L
840060251003,0,,20090531T0300-0800,44201,60,1440,20,008,0,1,45.4532,-100.3612,WGS84,1525,091,1,5,2,RC K L
840060251003,0,,20090531T0500-0800,44201,60,1440,21,008,0,1,45.4532,-100.3612,WGS84,1525,091,1,5,2,RC K L
840060251003,0,,20090531T0600-0800,44201,60,1440,20,008,0,1,45.4532,-100.3612,WGS84,1525,091,1,5,2,RC K L
840060251003,0,,20090531T0700-0800,44201,60,1440,34,008,0,1,45.4532,-100.3612,WGS84,1525,091,1,5,2,RC K L
840060251003,0,,20090531T0800-0800,44201,60,1440,51,008,0,1,45.4532,-100.3612,WGS84,1525,091,1,5,2,RC K L
840060251003,0,,20090531T0900-0800,44201,60,1440,58,008,0,1,45.4532,-100.3612,WGS84,1525,091,1,5,2,RC K L
840060251003,0,,20090531T1000-0800,44201,60,1440,66,008,0,1,45.4532,-100.3612,WGS84,1525,091,1,5,2,RC K L
840060251003,0,,20090531T1100-0800,44201,60,1440,70,008,0,1,45.4532,-100.3612,WGS84,1525,091,1,5,2,RC K L
840060251003,0,,20090531T1200-0800,44201,60,1440,66,008,0,1,45.4532,-100.3612,WGS84,1525,091,1,5,2,RC K L
840060251003,0,,20090531T1300-0800,44201,60,1440,67,008,0,1,45.4532,-100.3612,WGS84,1525,091,1,5,2,RC K L
840060251003,0,,20090531T1400-0800,44201,60,1440,73,008,0,1,45.4532,-100.3612,WGS84,1525,091,1,5,2,RC K L
840060251003,0,,20090531T1500-0800,44201,60,1440,68,008,0,1,45.4532,-100.3612,WGS84,1525,091,1,5,2,RC K L
840060251003,0,,20090531T1600-0800,44201,60,1440,69,008,0,1,45.4532,-100.3612,WGS84,1525,091,1,5,2,RC K L
840060251003,0,,20090531T1700-0800,44201,60,1440,58,008,0,1,45.4532,-100.3612,WGS84,1525,091,1,5,2,RC K L
840060251003,0,,20090531T1800-0800,44201,60,1440,33,008,0,1,45.4532,-100.3612,WGS84,1525,091,1,5,2,RC K L
```

AQCSV Format (3 of 3)



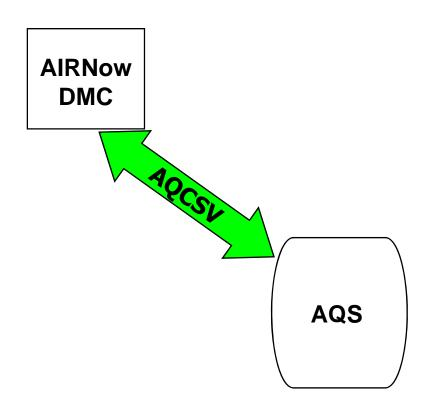
Status of AIRNow/AQS Data Exchange

The bad news:

- Some difficulties have been encountered with matching sites between AIRNow and AQS
- Backfilling of AIRNow data with AQS data has been delayed until FY 2011

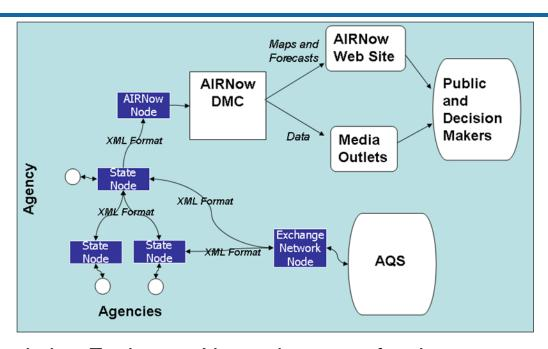
The good news:

- Web service is in place to send data from AIRNow to AQS.
- Reciprocal web service to send AQS data to AIRNow is on the way
- Usage of AQCSV in the future will prevent data mismatch issues





Data Exchange Node



- Uses the existing Exchange Network to transfer data among states, agencies, tribes, AQS, and AIRNow DMC
- Exchanges data between state and AIRNow DMC nodes using web services
- Allows simultaneous submittal to AIRNow and AQS
- Requires more programming effort

What does this mean for you?

Better data

- Backfilled with AQS data
- Support for AQS parameters

Easier data delivery

- AQCSV
- Possible XML data exchange node

Implementation schedule

- Work with vendors to add support for AQCSV
- Need to update your software
- OBS will be gradually phased out

Contact Information

U.S. EPA

AIRNow DMC

Phil Dickerson

dickerson.phil@epa.gov

John White

white.johne@epa.gov

Scott Jackson

jackson.scott@epa.gov

Tim Dye

dye.tim@epa.gov

Alan Chan

chan.alan@epa.gov

AIRNowDMC

AIRNowDMC@sonomatech.com